

## Planning Committee

To be held on Thursday 3<sup>rd</sup> February 2022

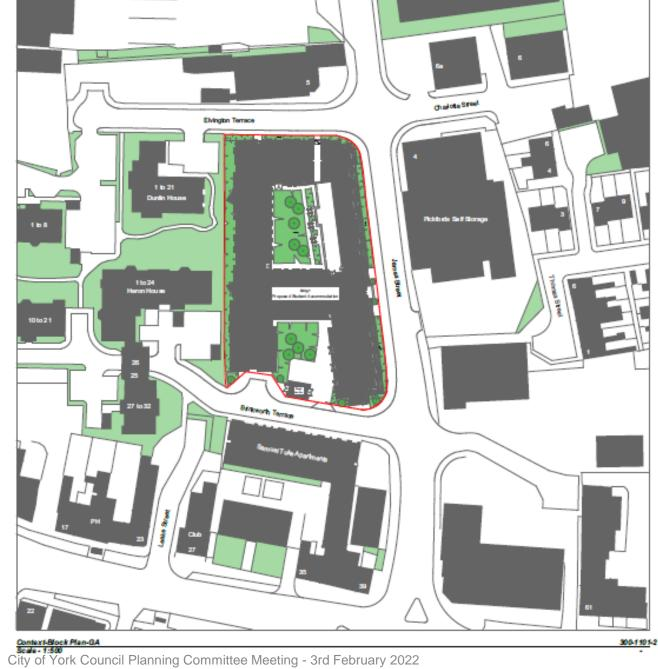
# 21/02164/FULM – Alton Cars Ltd, 3 James Street, York

Demolition of existing buildings and redevelopment of the site for purpose-built student accommodation with up to 319 bedrooms, associated communal facilities, car parking and landscaping

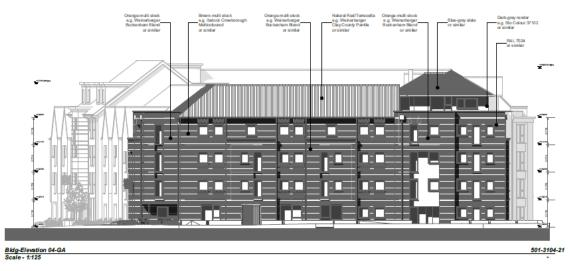


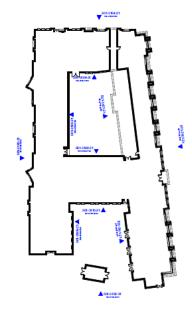
## Proposed Block Plan

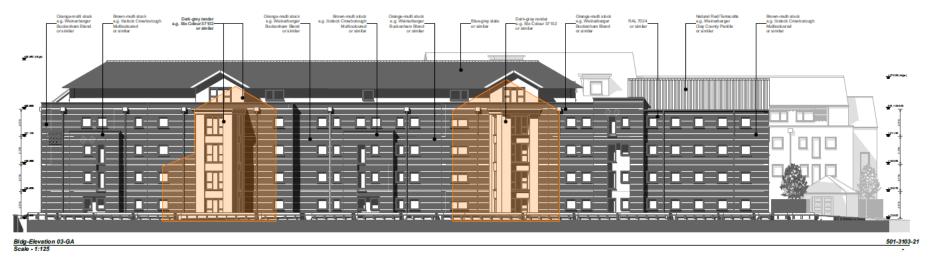




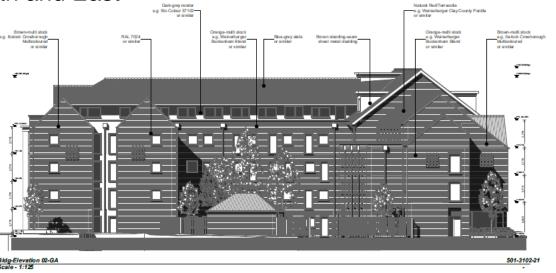
#### Proposed Elevations North and West

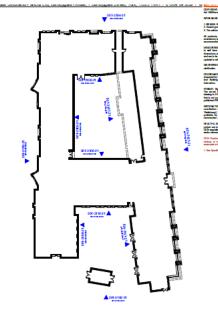








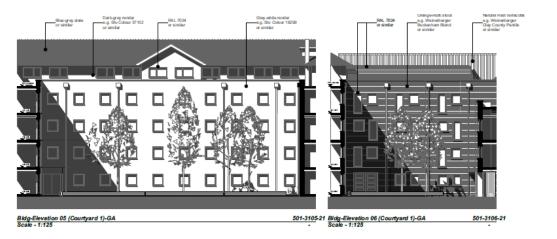





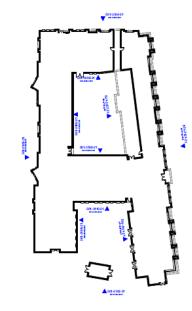




#### Proposed Elevations -Courtyards





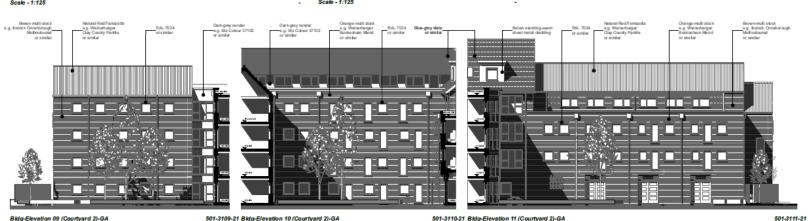


Site at 3 James St (Alton Cars), York - Proposed 3

ACY401v303

Bidg-Elevations (Courtyards)-GA

501-3100-2103 P 06





#### **Elevations with Materials**





COPP RECEIVE All algebra described in Chapter IV of the Copp (64), Codigns and Pale field Williams bear presently securised.



### Proposed Ground Floor Plan





## Proposed First Floor





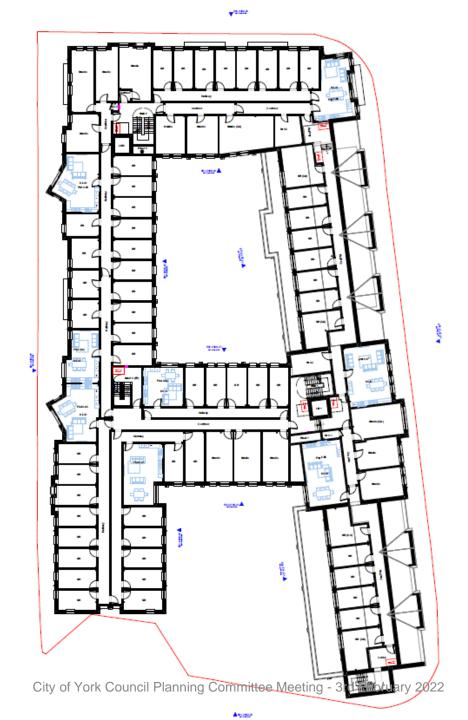
## Proposed Second Floor



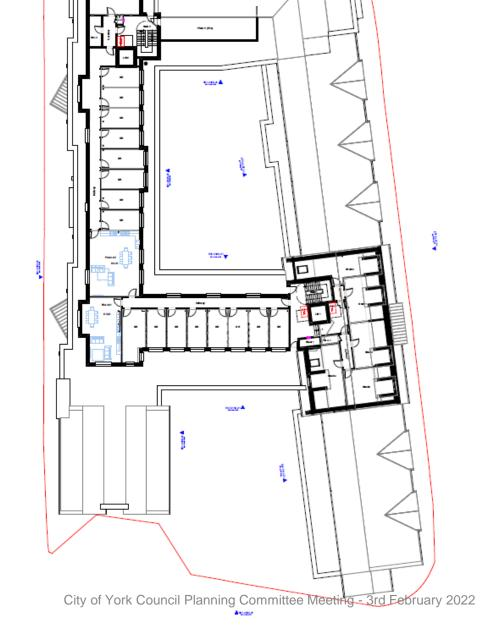


### Proposed Third Floor





## Proposed Fourth Floor



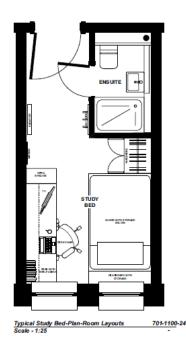


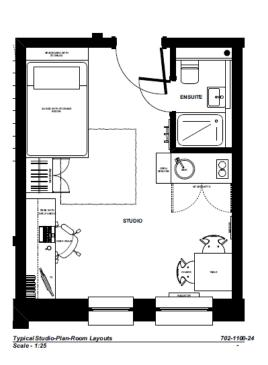
#### Site Plan – Overlooking Appraisal

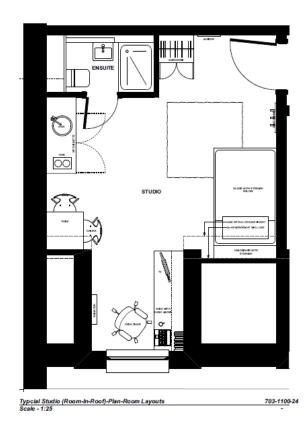




### Typical Room Layouts









#### High Level Views-Massing Model (1)

COPYRIGHT: All rights deachted in Chapter IV of the Copyright, Designs and Patent Ad 1998 have been generally asserted.

DIMENSIONS: All dimensions and away shown are 'as designed' and are measured t wall biss (excluding side frishes) unless otherwise indicated. Actual (as buil dimensions and areas include building bilerances. They will beenfore very according and are to be continued by also measurement. If in chubt, please, equastic of limition.

FORMAT: Digital data distribution means that documents may wrist in several format The current CGP dewing/log/ment set is published in PGF. If you are viewing this drawing in DWG/DWF (or other) turnst, it may contain data (e.g. quiblide the viewpor that is not current and should not be willed upon. Always, compare thes with the later published PDF version to confirm you are referring to current information.





#### 302-4105-31 High Level-View 05 (W)-Massing Model

Illustrating how the new composition replaces an unsightly industrial building to define one side of an existing semi-private landscaped courtyard with residential accommodation to significantly improve the environment for surrounding properties

#### High Level Views-Massing Model (2)

Crease Strickland Parkins Ltd, Bishopgate House, 1 Bishopgate Street, York, YO23 1WH | 01904 641289 | © 11912022 www.csparchitects.co.uk

COPYRIGHT: At rights described in Chapter IV of the Copyright, Designs and Patents Act 1988 have been generally asserted.

DBEINGORS: All dimensions and seas shows an 'as designed' and are measured to wall flow (sockeding sider finisher) unless otherwise indicated. Actual (as build interactions and resus indicate building bilanessa. They will benefit a sey scoringly and are to be confirmed by alls measurement. Hin doubt, gleane requestion/filmstim.

FORBAT: Digital data distribution means that documents may relat in several formats. The current CSP descriptionsment set by published in PCP if you are severing this description (MCMP) for other themset, array created data is, a calcide the visipant, that is not current and stand dred be relied upon. Always compare field with latest published CSP description to confirm you are referring to current information.



#### 302-4101-31 High Level-View 01 (SE)-Massing Model

Illustrating how varied roof profiles in the new composition blend with surrounding roofscapes to reinforce the existing townscape with similar scale and forms





#### 302-4102-31 High Level-View 02 (NE)-Massing Model

Illustrating how varied roof profiles in the new composition blend with surrounding roofscapes to reinforce the existing townscape with similar scale and forms

High Level-Views-Massing Model		P	302-4100-3101
Site at 3 James St (Alton Cars), York		_	ACY401
	-		Irmin
	Mess	cie	Wast along hardpoint represents to record alonestics of numbers to respect to CHC planning healthcair and arcestops companion a provision in according
	ini .	CW	NecDesing

DIMENS ONS: All dimensions and amas shown as wall from (auducing sitm finishes) unless oth dimensions and areas induse building bilennous, and as to be confirmed by the measurement. If in

FORBAT: Digital data distribution means that doc The current CIFF desing/document set is public drawing in DWA/DWF (or other) terrat, it may co that is not current and should not be read upon, published PDF version to con



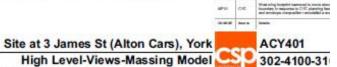
#### 302-4103-31 High Level-View 03 (NW)-Massing Model

Illustrating how varied roof profiles in the new composition blend with surrounding roofscapes to reinforce the existing townscape with similar scale and forms



#### 302-4104-31 High Level-View 04 (SW)-Massing Model

Illustrating how the new composition replaces an unsightly industrial building to define an attractive series of interlinked courtyard spaces that significantly improve the residential environment for surrounding properties



20 30

40mm (1:1.) Scales are as shown (§ A.) - Use figured dimensions only. Ib not scale of this drawing. Source: ACM401v303 ACv25



#### High Level Views-Massing Model (3)